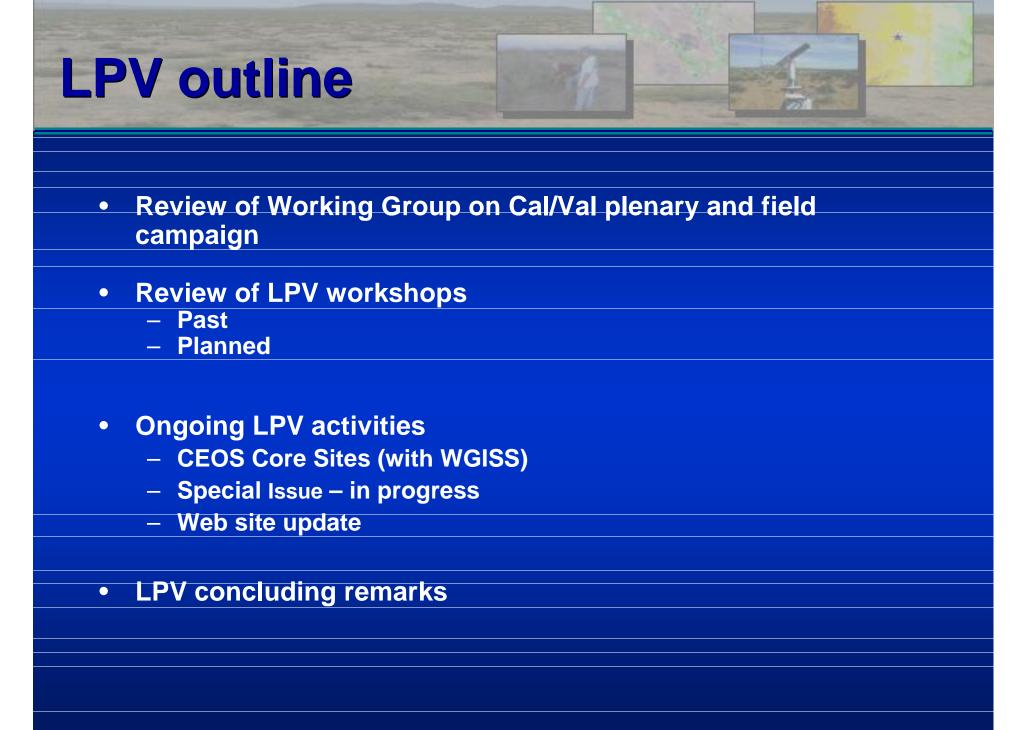
## **CEOS LAND PRODUCT**

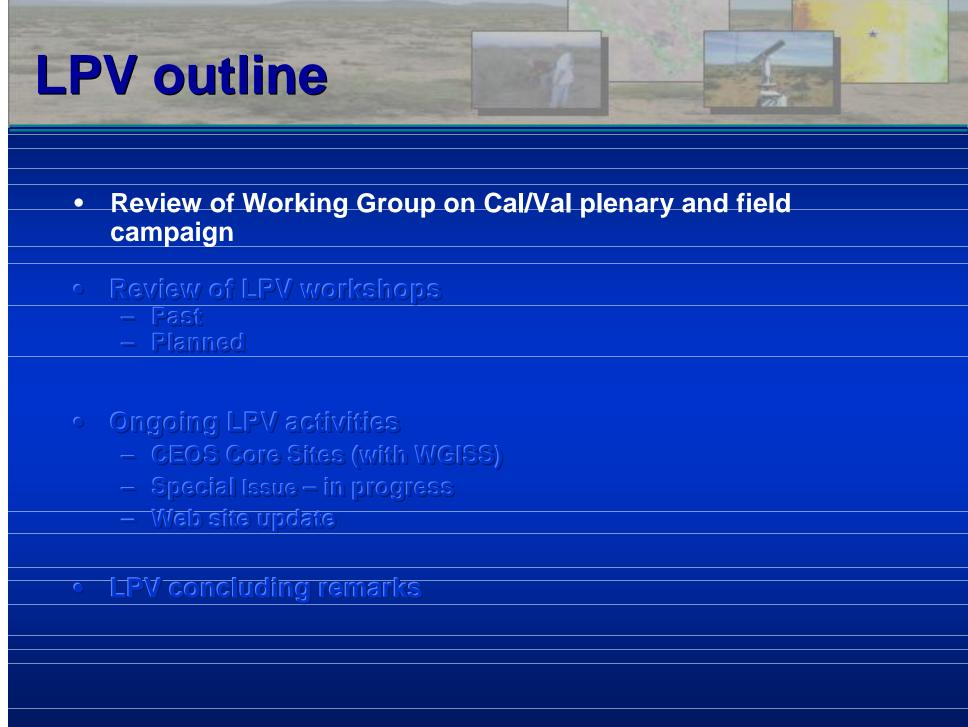


### SUBGROUP

Update to MODIS land discipline team Jeff Morisette jeff.morisette@nasa.gov, (301) 614-6676

24 March 2005





# **Review of WGCV meeting**

• A lot of discussion on the interaction between CEOS working groups and GEOSS

- First joint Working Group on Cal/Val Working Group on Information Systems & Services
- First attempt at field exercise in conjunction with a WGCV plenary meeting

### CEOS/WGCV/LPV Organizational Structure



CEOS

*Committee on Earth Observing Satellites* (NASA rep = **Ron Birk**)



WGCV Working Group on Cal/Val (NASA rep = Garik Gutman Current Chair Steve Ungar/Goddard)



### LPV

Land Product Validation Subgroup (NASA rep & current chair = Jeff Morisette Past chair = Jeff Privette)

## **Goals for field campaign**

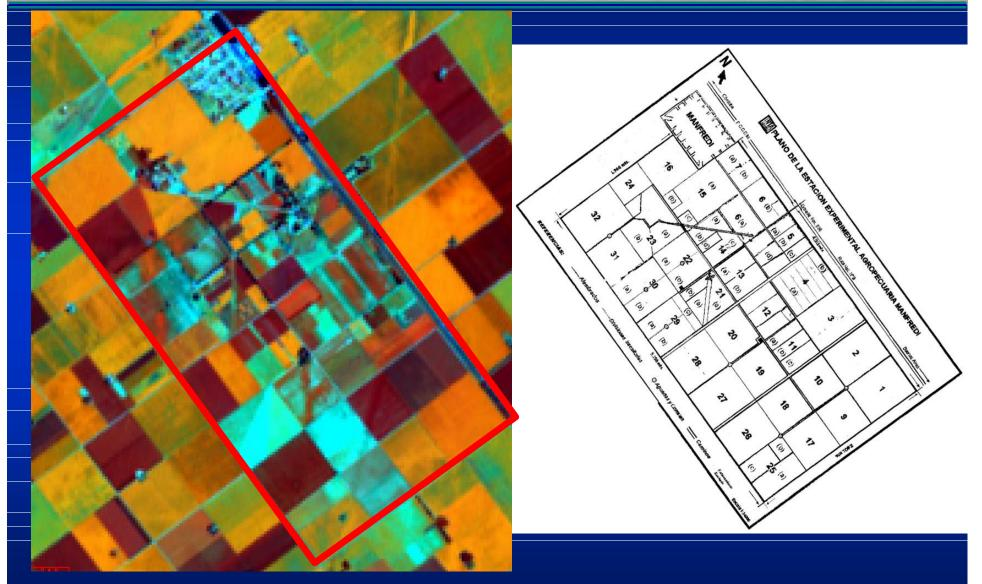
- Add a South American agricultural site to the LAIintercomparison activity
- Test the three different LAI measuring instruments' sensitivity to sun light conditions
- Develop a MODIS land cover reference map of detailed agricultural information
- Related to the field campaign build on the "Global Observation of Forest Cover/Land Dynamic" (GOFC/GOLD) South American Network.

### **Data Collection**

- Field Spectrum
- Sun photometer
- AccuPAR
- Digital Hemispherical photos
- Field Survey of entire Manfredi site




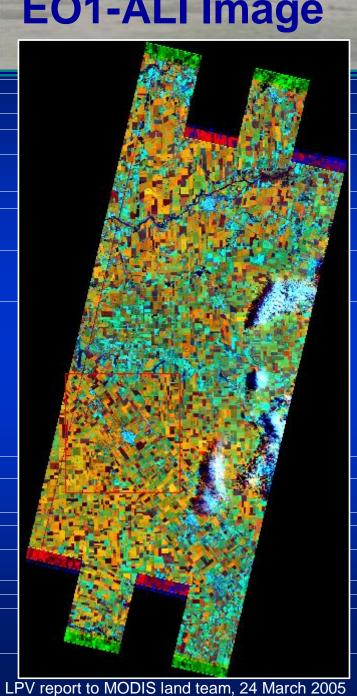
### **Manfredi INTA Site**



### **EO1-ALI Image**







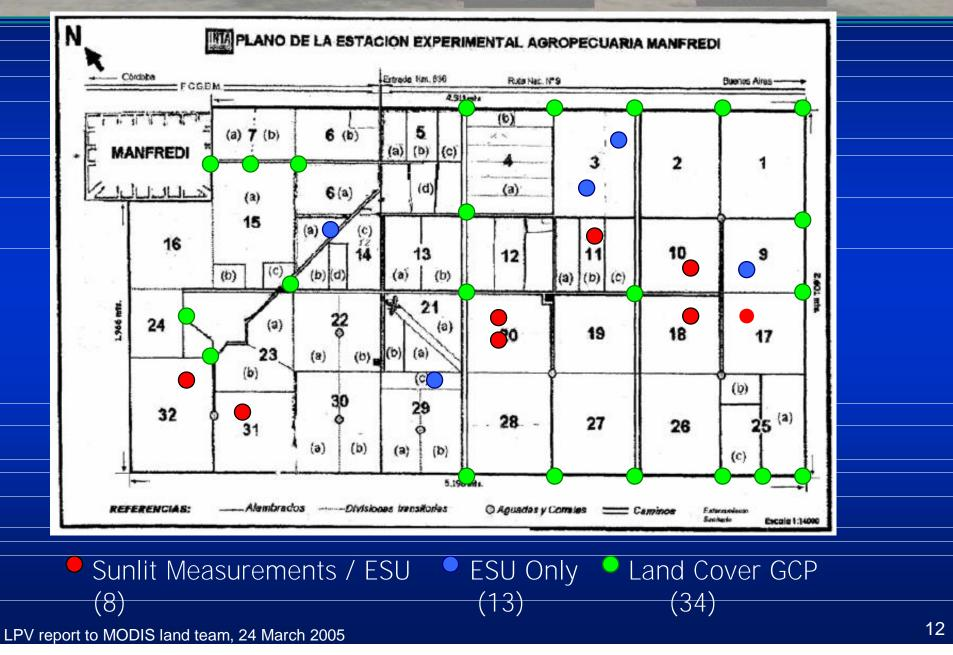
## **Sky condition experiment**

# **Corn – diffuse lighting**

## **Sky condition experiment**

# Corn – full sun

### Manfredi Fieldwork, March 2005



### **Lessons learned from field exercise**

It is feasible to conduct a (somewhat limited) field campaign in conjunction with a WGCV plenary meeting

More lead-in time

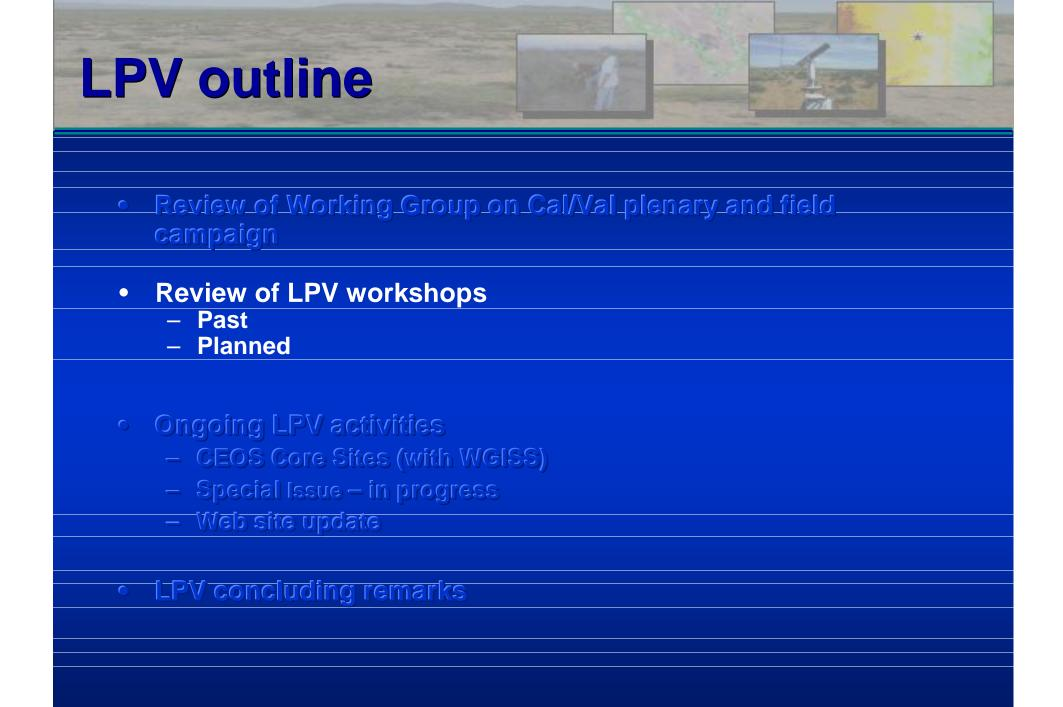
- for instruments to be gathered and shipping documents to be gathered
- buy-in from CEOS members to acquire and share "tasked" satellite data
- Focus on an area/topic of "user concern" where field work can help the user with the data or improve the product for a particular need
  - Perhaps within one of the GEOSS focus areas

May need to add an "outreach" component to bring together CEOS producers and local users to help define the goals of the campaign and follow-up with the data from the campaign

Might consider conducting field campaigns every-other meeting, with a "results" workshops staggered in-between

All CEOS members need to step-up with acquisition of any highresolution satellite data that need to be tasked

 Main constraint on LAI validation will be acquisition date of cloud free high-res data (hoping to get EO-1 and/or ASTER)



### **Topical workshops**

Results workshop for LAI-intercomparison

16 August 2004, University of Montana, Missoula, USA

Established an agreement for data sharing and a paper submitted to the special issue

#### Ground-based Accuracy Assessments for Fire Occurrence and

**Deforestation Events** 

26 July 2004, Brasilia

Part of the Large scale study of the Biosphere and atmosphere in Amazonia (LBA)

#### GOFC-GOLD/FAO Workshop on Harmonization of Global Land Cover Products

15-16 July 2004, FAO in Rome A manuscript on this issue has been submitted to the special issue

### Upcoming...

Albeo	do/BRDF Intercomparison
	April 2005 Austria, Vienna (in conjunction with EGU)
Cont	inuous Fields validation
	late summer 2005, location to be determined
Valid	ation of multi-sensor time series
	2006, location to be determined
	perhaps in conjunction with other disciplines
	- I show a second state of the second state of a second state of the second state o

perhaps associated with a "sustainable agricultural and desertification" mtg.

INTEGRATION WITH GLOBAL OBSERVING SYSTEM FOR CLIMATE IMPLEMENTATION PLAN



### **Essential Climate Variable for land:**

River Discharge	Permafrost & seasonally frozen ground
Lake Level/Area	Albedo
Ground Water	Land Cover
Water Use	fAPAR and LAI
Snow Cover	Biomass
Glaciers and Ice Caps	Fire Disturbance

MODLAND validation will watch if & how these are adopted into NASA priority climate data record LPV will watch if & how these are adopted by GEOSS

WMO, 2004. Implementation Plan for the Global Observing System for Climate in Support of the UNFCCC, October, GCOS - 92, WMO/TD No. 1219, United Nations Environment Programme International Council.

# **LPV outline**

- <u>Review of Working Group on Cal/Val plenary and field</u> campaign
- Review of LPV workshops
  - Past
  - Planned
- Ongoing LPV activities
  - CEOS Core Sites (with WGISS)
  - Special Issue in progress
  - Web site update

### LPV concluding remarks

## **CEOS Core Sites**

	ETM+	MODIS	ASTER	SRTM	NED	Lidar	AVHRR	SPOT VEG	MERIS	CHRIS
Barton Bendish	х	Х					0	0	X	
Boreas North	X	Х	X				0	0	Х	
Harvard	X	Х		X	X		0	0	X	
Mongu	x	Х	x				О	ο	x	
Puget Sound	x			X	x	Link	0	0		
Railroad Valley	X		X	X	x		0	0		
Southwest Amazon							0	0		
Uardry	x	х					Ο	0	х	

X = data at USGS/EROS O = "distributed data" **CEOS Core Sites** 




National Center, EROS - WGISS & WGCV Test Sites



#### CEOS Working Group on Information Systems and Services Test Facility for the Working Group on Calibration and Validation -- Land Product Validation Test Sites

This prototype is being developed in partnership between the Working Group on Calibration and Validation (WGCV <u>http://wqcv.ceos.org</u>) and the Working Group on Information Systems and Services (WGISS <u>http://wgiss.ceos.org</u>) and provides a good opportunity to demonstrate and improve upon the suite of WGISS tools and services that can be applied to assist with land product validation activities. This prototype is only one example of what can be done through CEOS collaboration efforts."



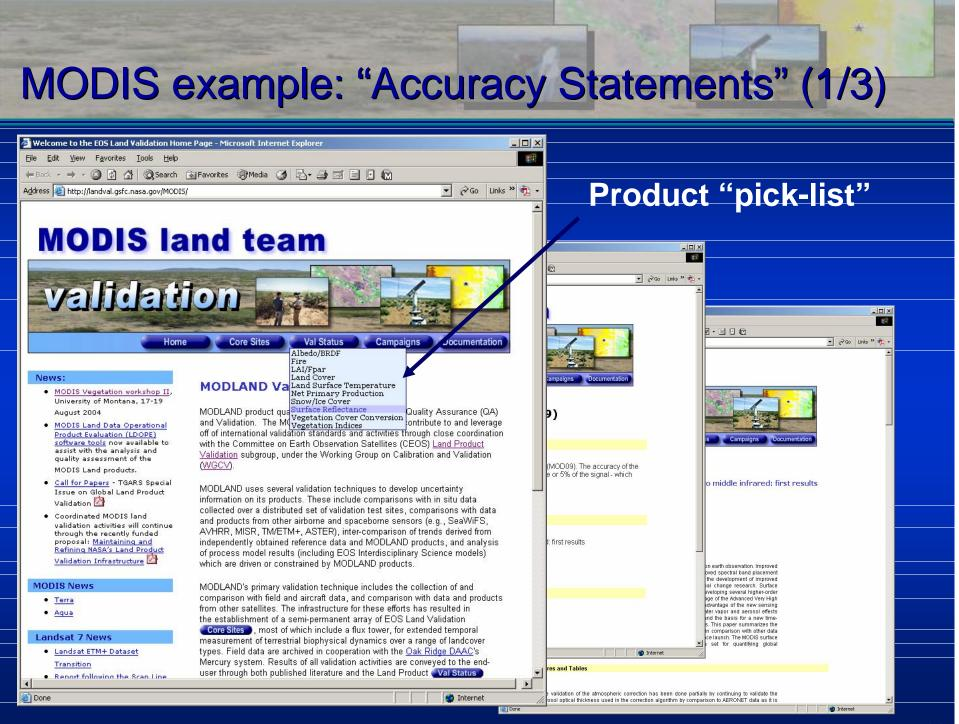


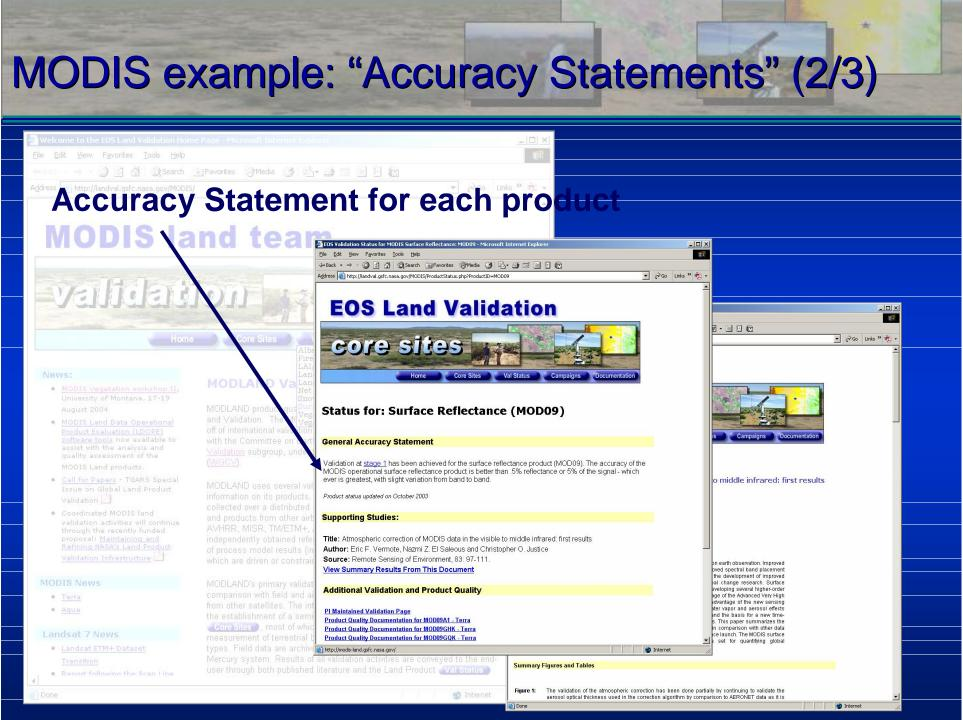
#### http://edcsgs16.cr.usgs.gov/wgiss/

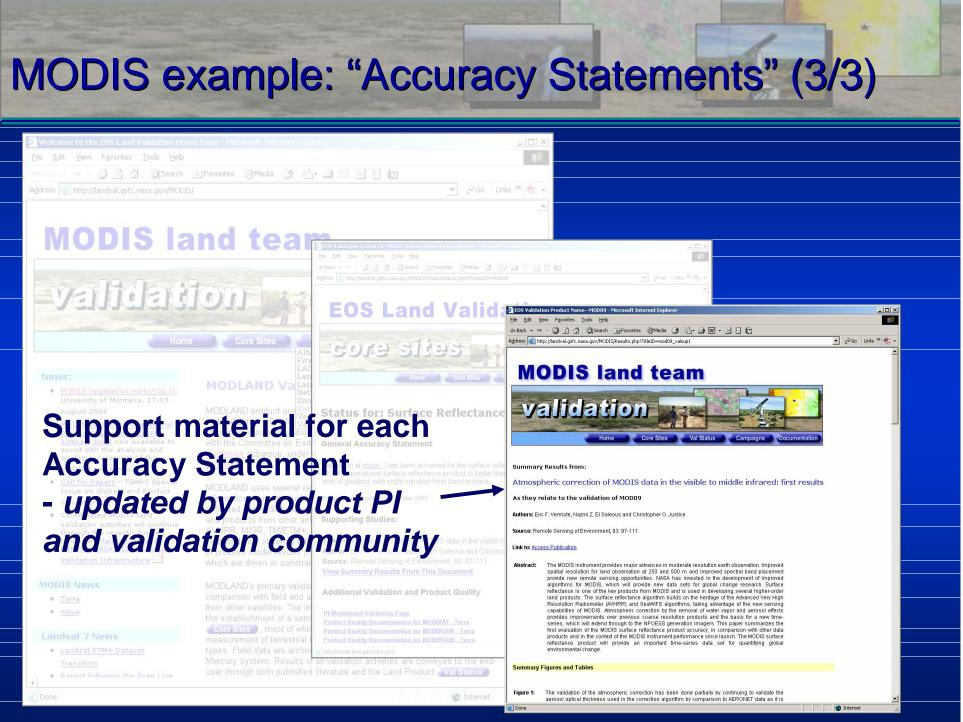
# LPV "Special Issue" – ongoing

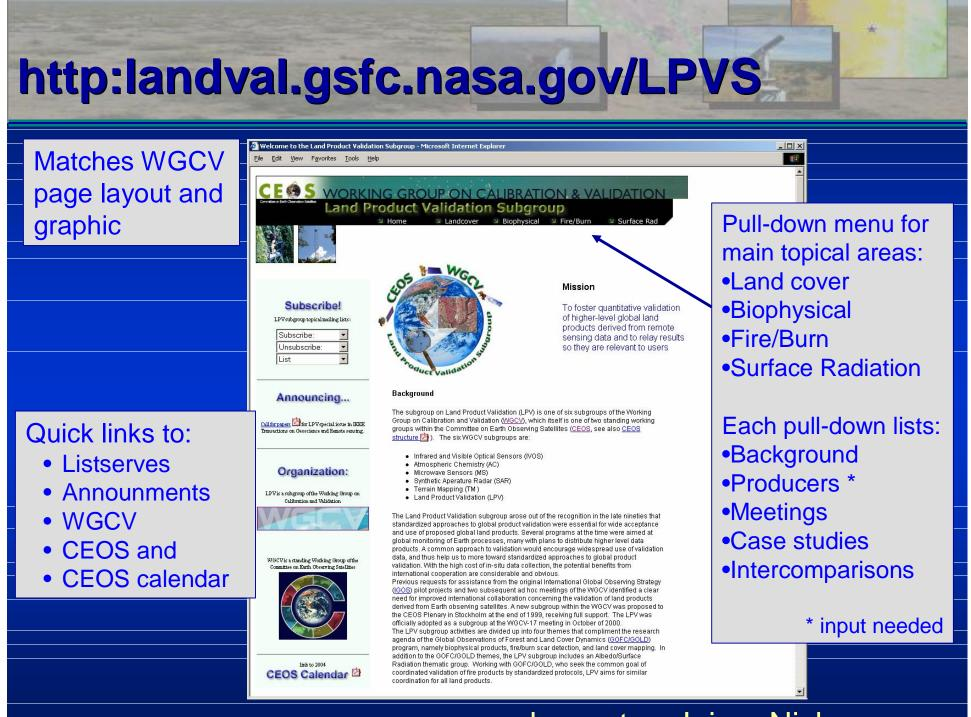
- Special Issue: describing the state of the art research on both protocol and results for validation and accuracy assessment of global land products (Liang, Baret and Morisette, eds.)
- MODIS related = VI(2), LAI(8), Fapar(2), NPP/GPP(2), LST(1), LC(2), fire(1)
- Others = LC(3), BRDF(2)
- Several members from the user community have agreed to write a note for each section on the implication for the uncertainty/validation of the products (land cover, fire/burn), but still need an article on biosphysical parameters.

2004								2005									2006							
	М	A	М	J	J	А	S	0	N	D	J	F	М	А	М	J	J	А	S	N	D	J	F	М
Announcement																								
Validation papers				su	bmi	ssio	ns			rev	view	S		rev	isio	ns	rev	riew	7	fiı	nal/p	orof	5	
User perspective papers							st	ıbm	issio	ons				rev	riew	S	re	visi	ons		fi	nal/j	prof	S
Publication date																				Mar	ch 2	2006	<b>·-</b> >	



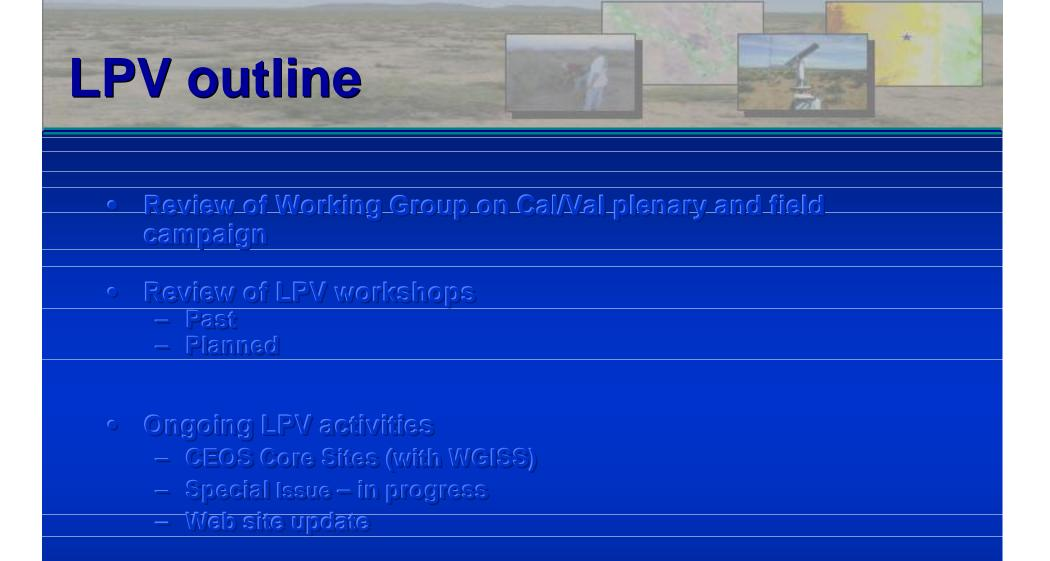






### web curator: Jaime Nickeson

24



#### LPV concluding remarks

### LPV concluding remarks

- Defining user accuracy requirements and getting users to respect product accuracy remains a challenge

   use validation site where site contacts are using the MOD res. data
- There are no established standards on how to relay product accuracy to users
  - "confidence layers" are likely to be the best approach
- Perhaps WGCV has not been consistent among subgroups ("land"/ "atmosphere" or "biophysical"/"atmospheric chemistry")
- WGCV may need to integrate better with the Ocean Color community
- Multi-sensor products offer great potential. The related algorithms will require an understanding of the accuracy of each sensor's input. A demonstration of this might help justify proper cal/val to the GEOSS principals.