



Land Processes DAAC Update

November 2, 2006

Tom Maiersperger¹ Principal Scientist, LP DAAC

1 SAIC, contractor to U.S. Geological Survey (USGS) Center for Earth Resources Observation and Science, Sioux Falls, SD. Work performed under USGS contract 03CRCN0001.



Outline

- Historical Context
- Summary Archive & Distribution Metrics
- FY07 Projects
 - MRTWeb
 - Website Redesign
- Other Focus Areas
 - System Evolution
 - Science Activities
 - SAP to UWG





Historical Context

2000 2007

MRTWeb

System Design Implement Maintain Evolve

Missions TERRA AQUA SR

Collect's C1 C3 C4 C5

Access EDG Data GloVis

Tools & MRT I

Tools & MRT HEG
Services LDOPE
MRTswath

USGS LONG TERM ARCHIVE





Public Holdings

1.2 Petabyte Archive*

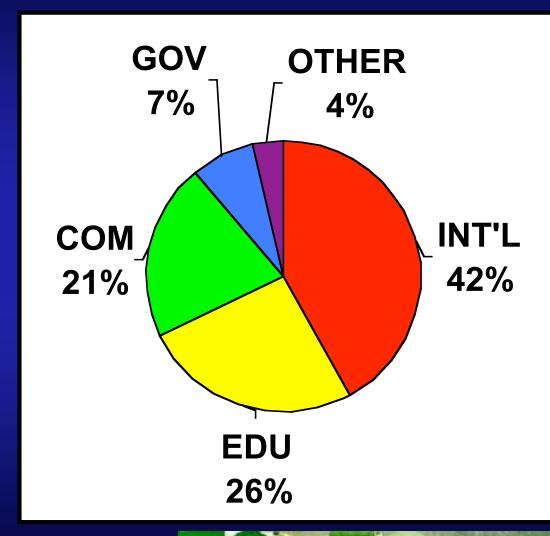
	MODIS Land	ASTER
Products	64	17 14 on-demand
Scenes	14 M	1 M
Online	25 TB	5 TB
Nearline	1100 TB	110 TB

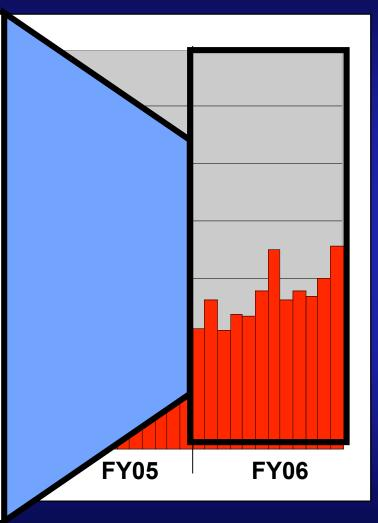
^{*} Includes 2.4 TB of EOS Land Validation Data





MODIS Distribution (granules / month)

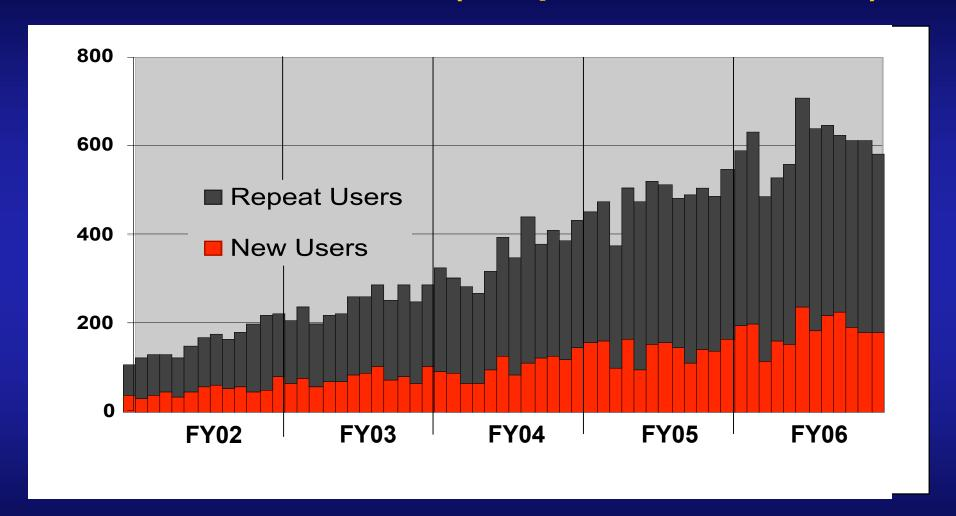








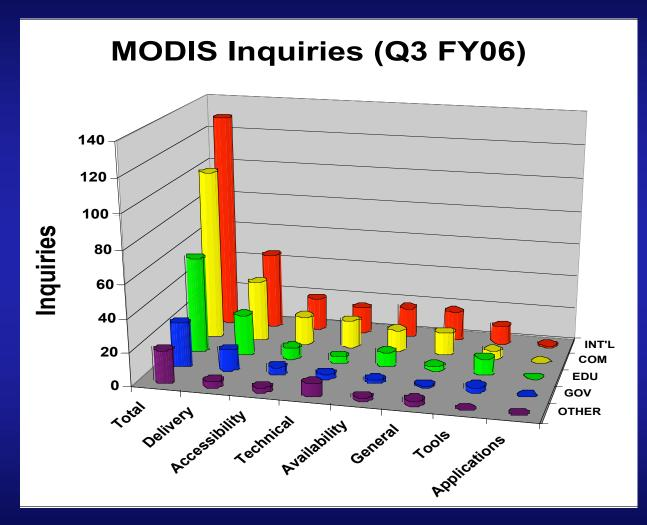
MODIS Distribution (unique users / month)







Gauging User Community Needs







MRTWeb (FY07)

- User need: Improved MODIS data discovery and delivery services
 - Leverage existing GloVis and MRT code
 - Unified, Web-based user interface
 - Tile-based data discovery, mosaicking, spatial and band subsetting, reprojection, reformatting
 - Rapid development includes user feedback (beta target early CY07)



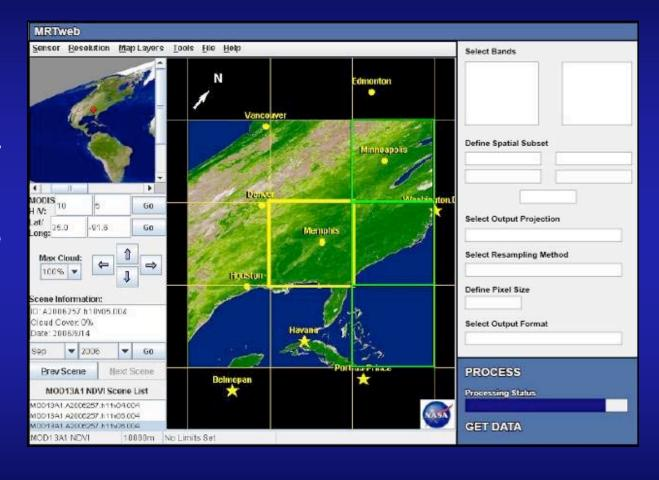


MRTWeb Concept

Discover

Visualize

Select



Parameterize

Process

Monitor

Retrieve





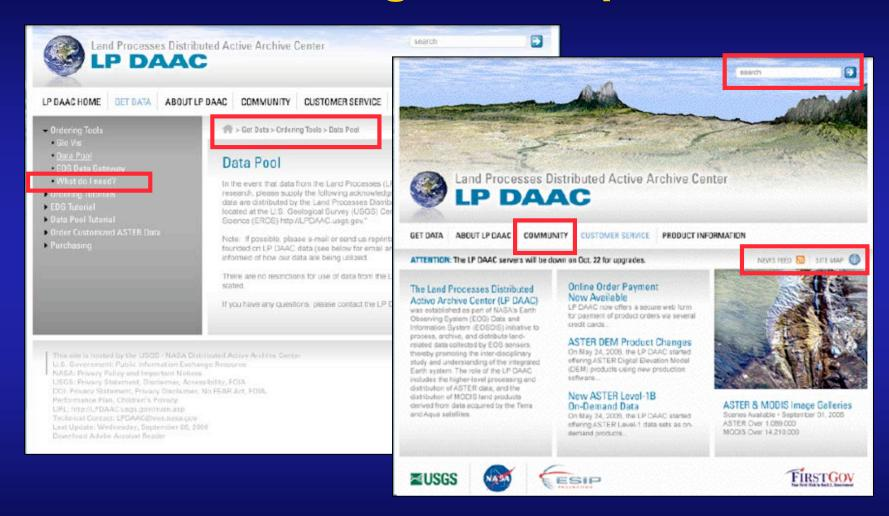
Website Redesign (FY07)

- User Need: Improved access to MODIS information:
 - Streamline site navigation
 - Clarify product specifications & documentation
 - Provide clear pathway to appropriate data acquisition method
 - Communicate connection to the larger community
 - Communicate significance and impact of MODIS land data products
 - Institute additional user feedback mechanisms





Website Redesign Concept







System Evolution (ongoing)

- Goal: Improve flexibility and operational efficiency of core systems
 - Reduce ECS code
 - Reuse and adapt best existing USGS and NASA components, create new components where necessary
 - Increase online holdings
 - Implementation through CY 2008





Science Activities (ongoing)

- Goal: Increase LP DAAC Science activities
 - Continue to seek and work projects based on external funding opportunities
 - Leverage USGS EROS and SDSU expertise and interests to build relevant partnerships





Transition SAP to UWG (FY07)

- Goal: Improve LP DAAC Science steering function (UWG)
 - In concert with NASA
 - Harmonize charter with other NASA User Working Groups
 - Refresh group composition
 - Establish structural relevance







tmaiersperger@usgs.gov

(605) 594-2685



