# **Terra and Aqua MODIS Instrument Status**

## Jack Xiong

#### Code 614.4, NASA Goddard Spaced Flight Center

**Acknowledgements:** 

**MODIS Support Teams (MCST and SDST)** Science Discipline Cal/Val Representatives

MODIS Science Team Meeting, Marriott ICC, Hyattsville, MD 20783 (May 18, 2011)

#### Terra MODIS: over 11 years of successful operation Aqua MODIS: over 9 years of successful operation





### MODIS observations: 36 bands (VIS - LWIR)

An unprecedented amount of data products with significant contributions to the broad user and science community

## **Recent Activities**

- Senior Review for both Terra and Aqua Missions
  - Terra effort led by M. Imhoff (Project Scientist)
  - Aqua effort led by C. Parkinson (Project Scientist)
  - MODIS contributions provided by M. King (Team Leader) with input from discipline and support team leads
- MODIS Calibration Workshop (May 17, 2011)
  - Presentations from members of MODIS calibration support team and science discipline representatives
  - Over 65 participants (69 last year for the MODIS/VIIRS calibration workshop)
  - Continuous and additional calibration efforts are needed to address all the existing and newly identified issues
  - All presentation materials will be posted on MODIS website

## **Instrument** Operations

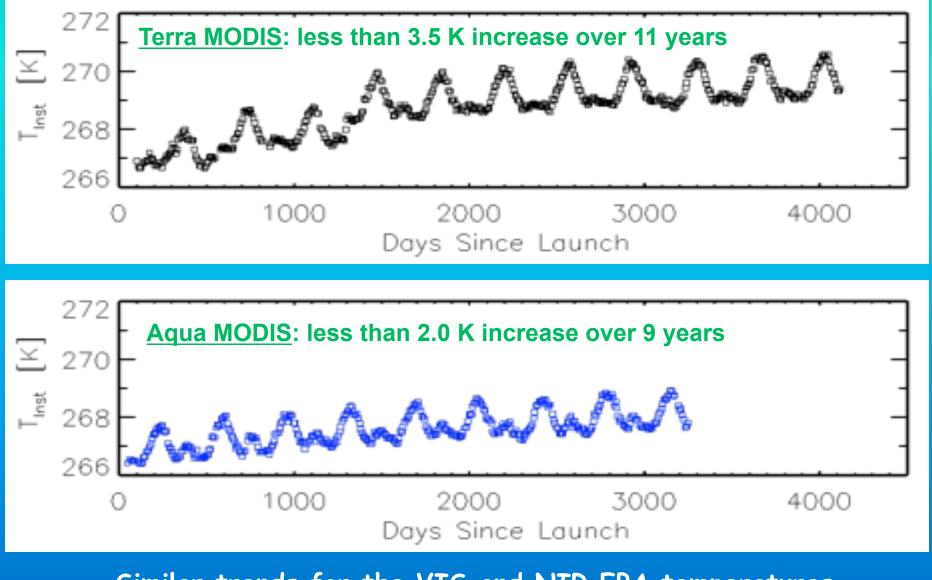
#### No New Changes to Instrument Operational Configurations

#### Terra MODIS

- A-side: launch to Oct 30, 2000
- B-side: Oct 30, 2000 to June 15, 2001
- A-side: July 02, 2001 to Sept 17, 2002
- A-side electronics and B-side formatter: Sept 17, 2002 to present
- BB temperatures set at 290K
- Cold focal plane assemblies (FPA) controlled at 83K
- Aqua MODIS
  - Same B-side configuration since launch
  - BB temperatures set at 285K
  - Cold FPA controlled at 83K

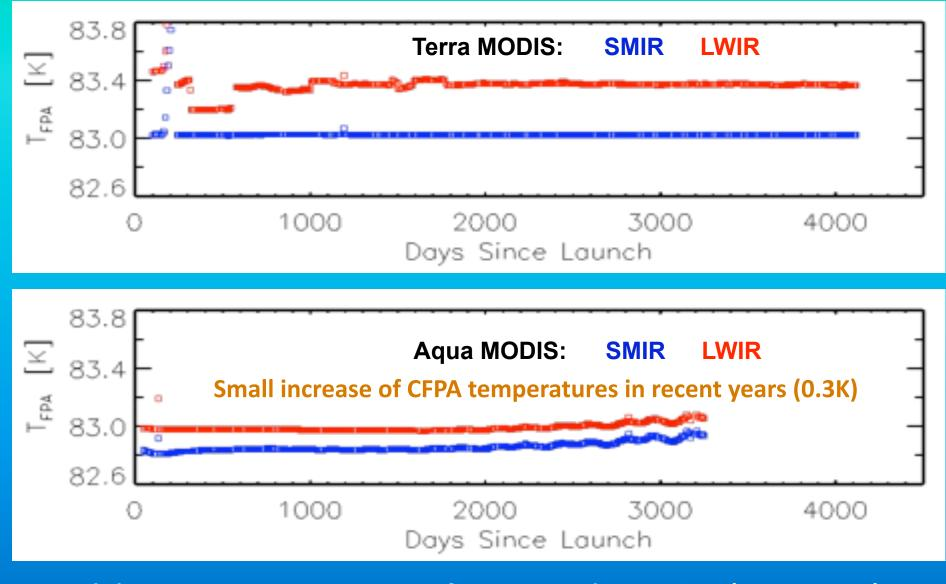
#### Details of MODIS operational activities available on MCST Webpage Page 4

#### **Instrument Temperatures**



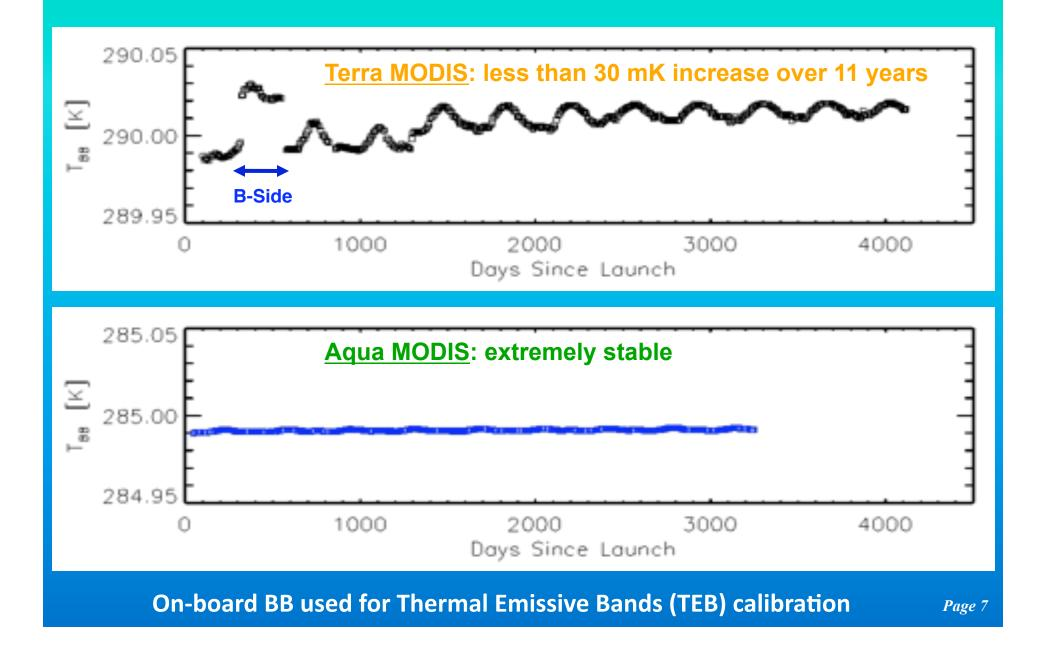
Similar trends for the VIS and NIR FPA temperatures Page 5

#### Cold Focal Plane Assembly (FPA) Temperatures

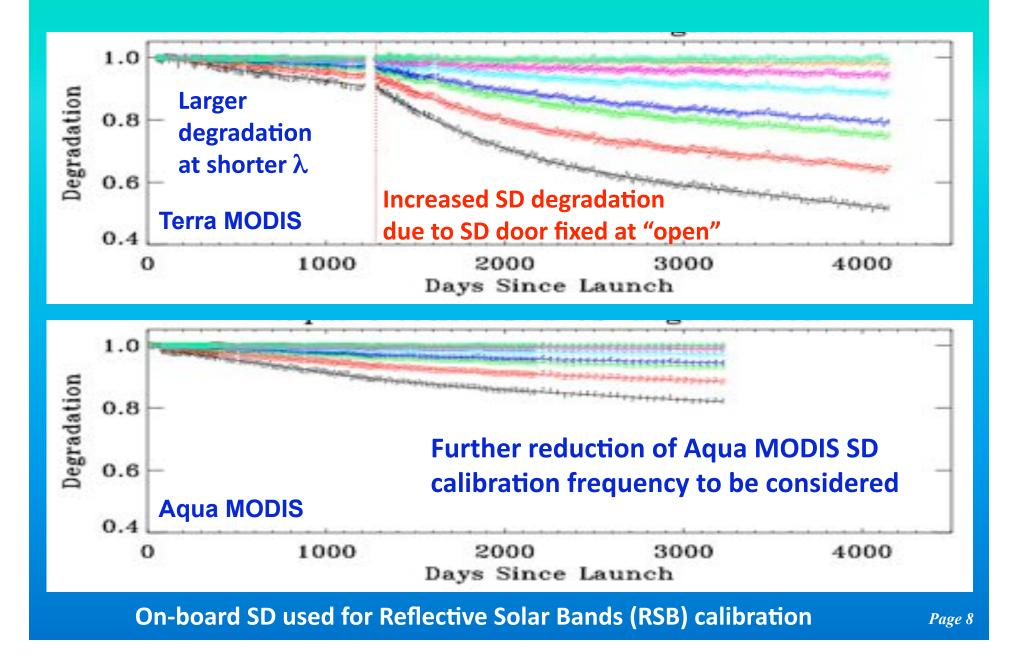


Workshop on Aqua MODIS CFPA Performance and Operation (May 7, 2010) Page 6

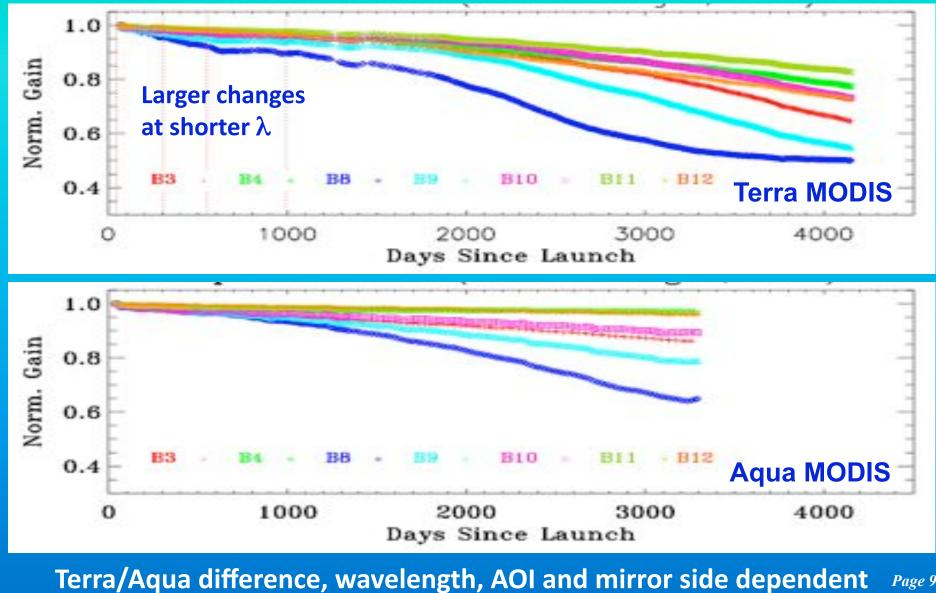
#### **Blackbody Temperatures (nominal operation)**



### Solar Diffuser (SD) Degradation

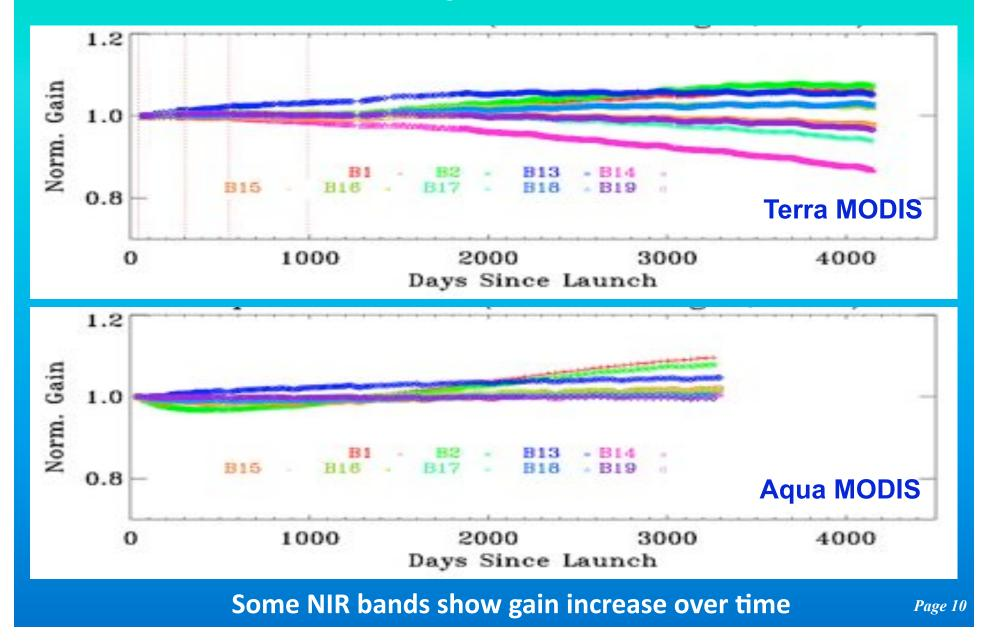


## **RSB** Spectral Band Responses (VIS) Band Averaged, Mirror Side 1

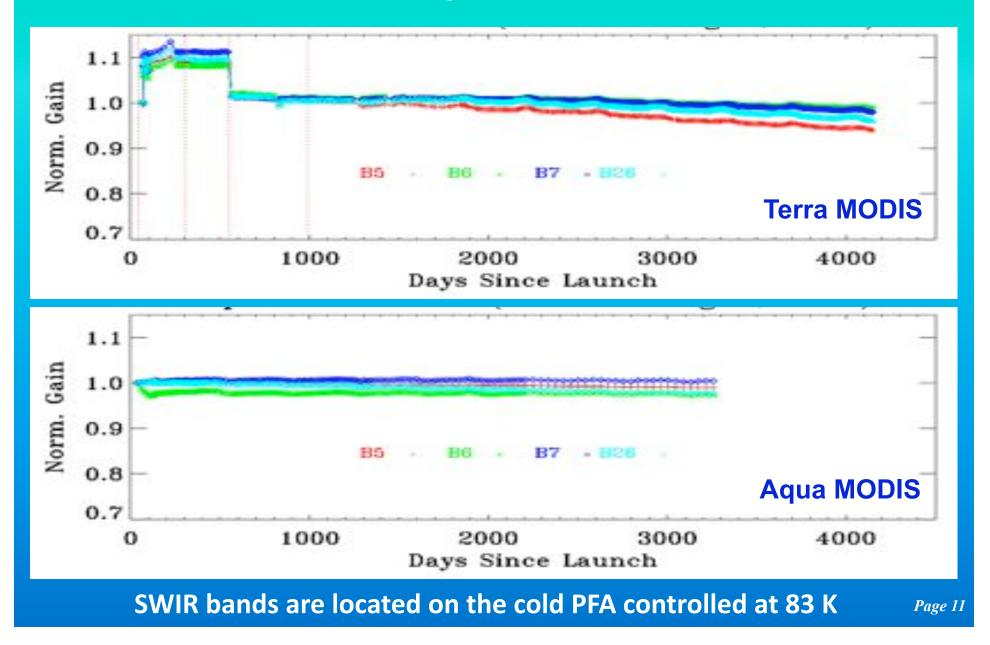


Page 9

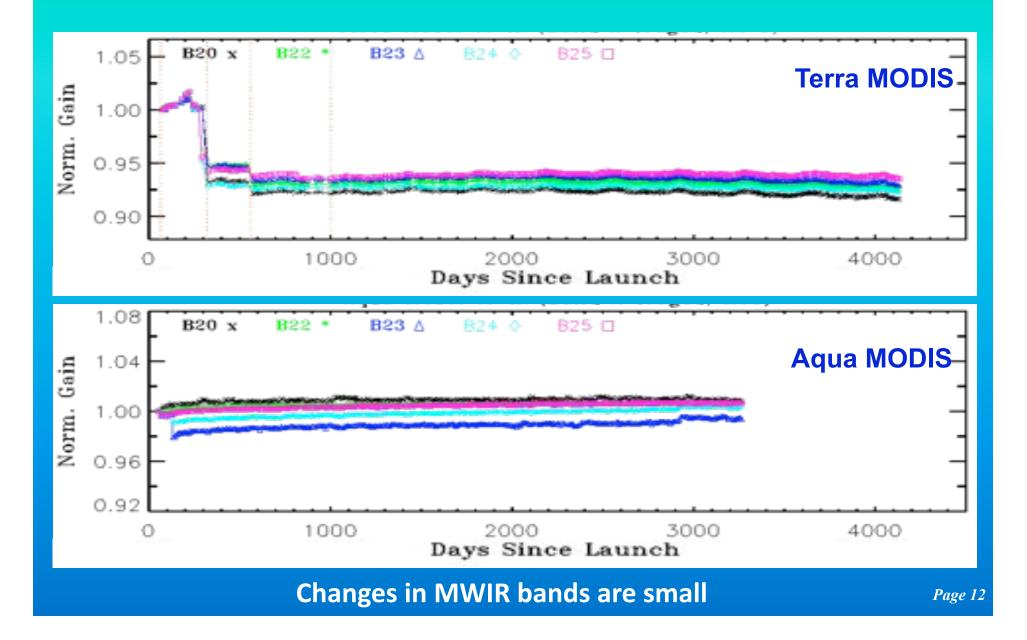
## RSB Spectral Band Responses (NIR) Band Averaged, Mirror Side 1



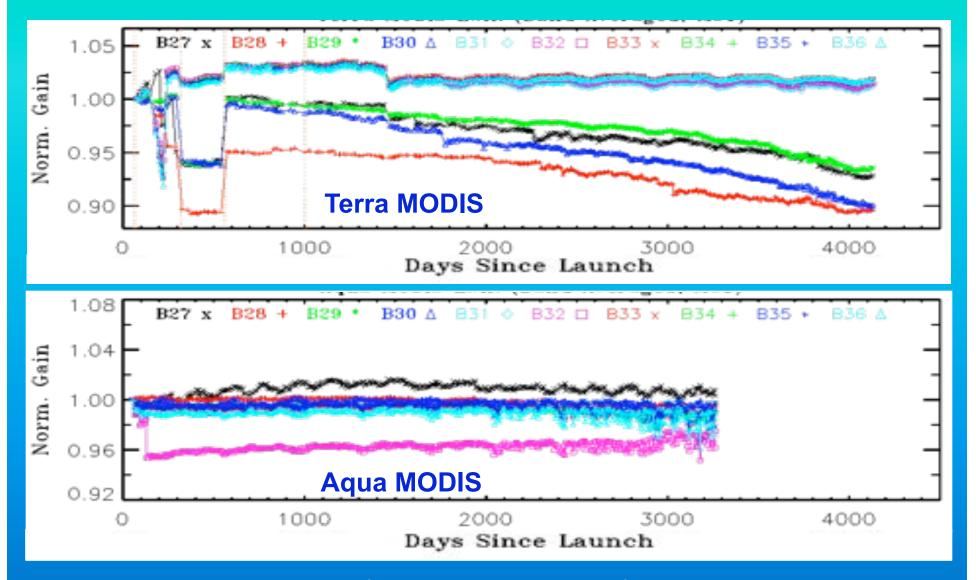
## RSB Spectral Band Responses (SWIR) Band Averaged, Mirror Side 1



### TEB Spectral Band Responses (MWIR) Band Averaged, Mirror Side 1

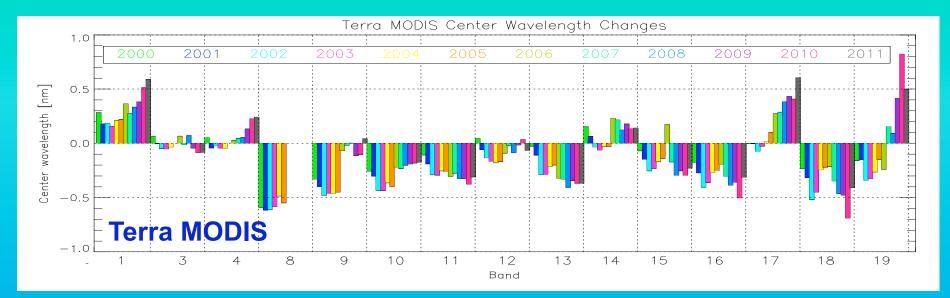


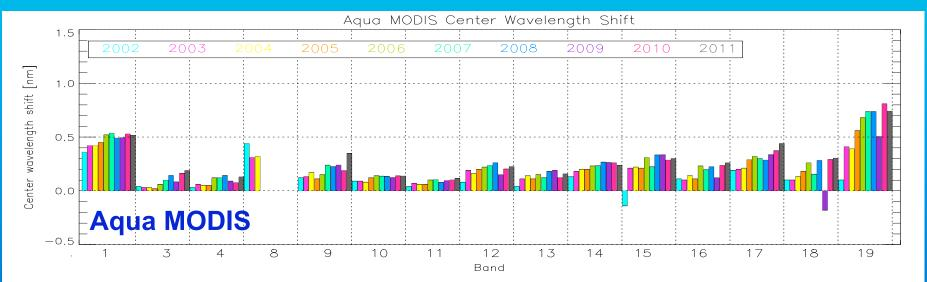
### TEB Spectral Band Responses (LWIR) Band Averaged, Mirror Side 1



Relatively large gain changes (up to 7% over 11 years) for Terra LWIR PC bands Page 13

#### VIS and NIR Center Wavelengths (CW)

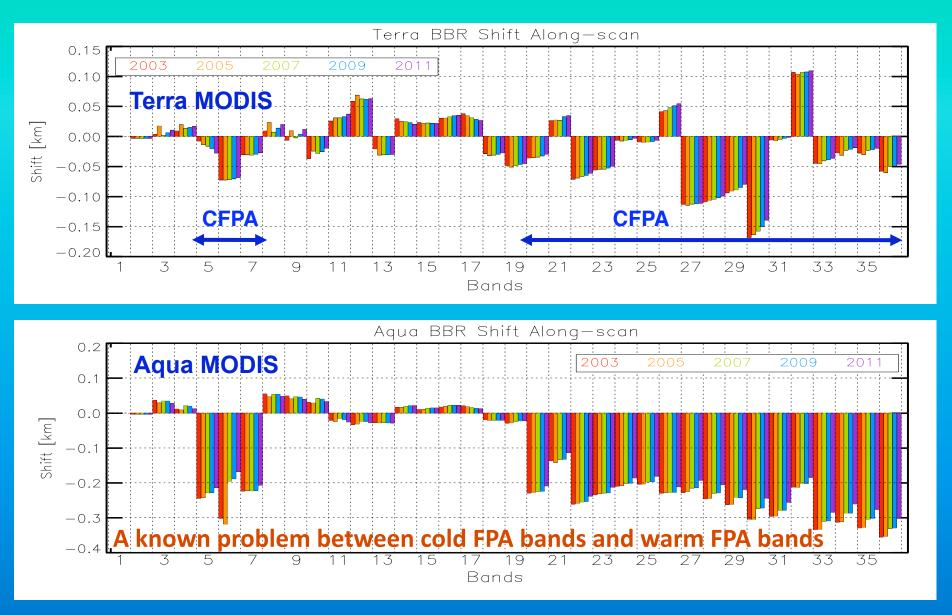




On-orbit changes in CW are less than 0.5 nm for most VIS/NIR

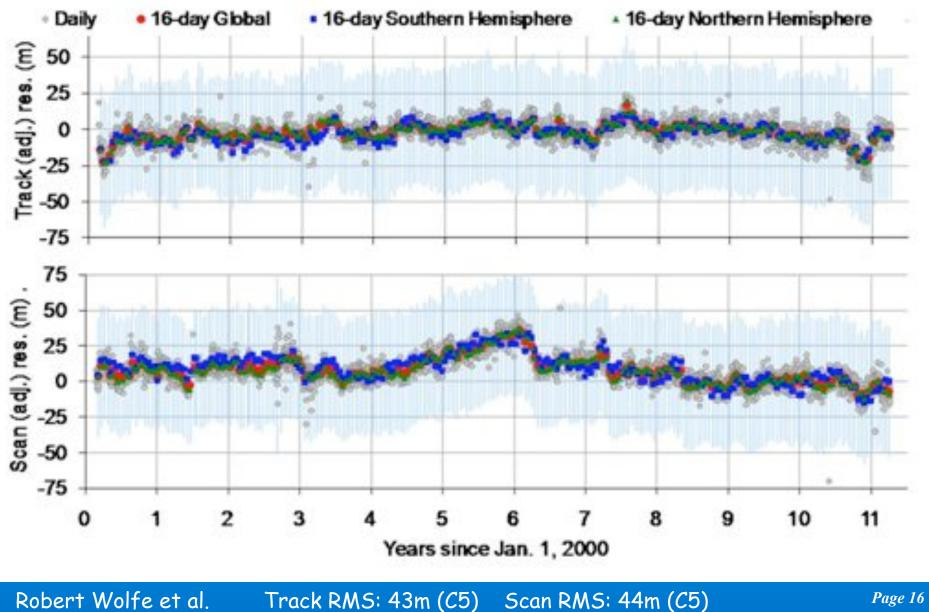
Page 14

#### **Band-to-Band Registration (BBR)**

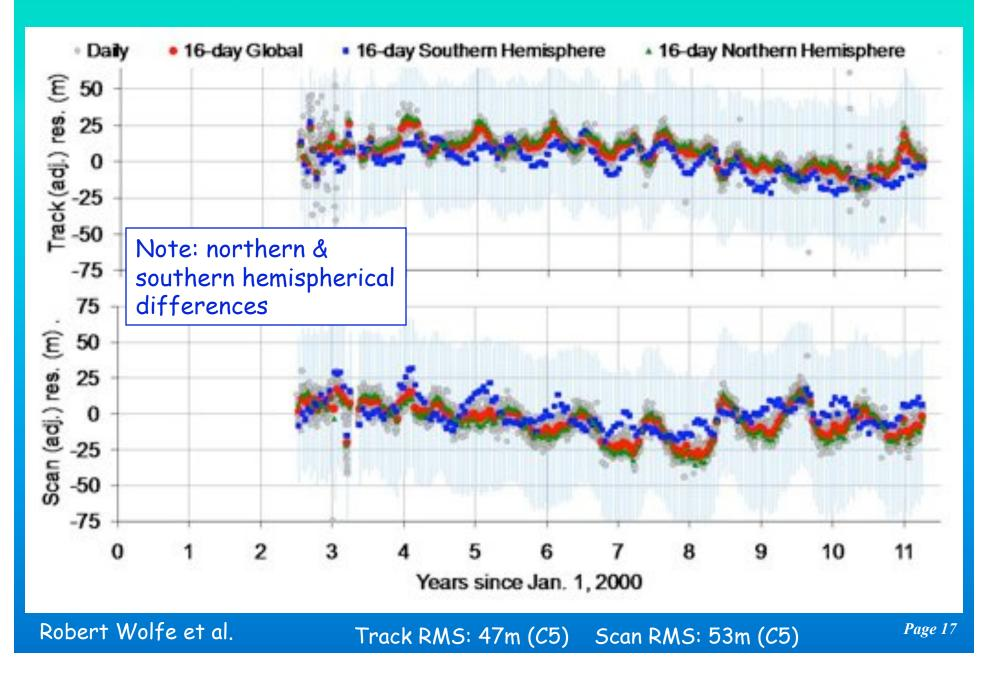


On-orbit changes in BBR are small in both scan and track directions Page 15

#### **Terra MODIS Geolocation Results (C5)**



### Aqua MODIS Geolocation Results (C5)



## Instrument Performance Summary (1)

- Both instruments continue to operate normally
  - Changes of instrument and warm FPA temperatures are less than 3.5K for Terra MODIS over 11 years; less than 2K for Aqua MODIS over 9 years
  - Terra MODIS cold FPA temperatures remain stably controlled at 83K
  - Gradual decrease of Aqua MODIS cooler margin has led to small increase (up to 0.30K), orbit-to-orbit and seasonal variations of its cold FPA temperatures
    - A workshop on Aqua MODIS CFPA performance and operation was held on May 7, 2010 (decision reached to maintain current operational configuration unless there is an evidence that the current CFPA performance has a negative impact on science data product quality)

All on-board calibrators continue to provide key design functions

- BB temperatures remain extremely stable for both Terra and Aqua MODIS, short- and long-term
- Terra MODIS SD door has permanently fixed at the "open" position since July 2, 2003, which has led to increased SD degradation rates

## Instrument Performance Summary (2)

- Radiometric (36 spectral bands with 490 individual detectors)
  - There are no new noisy and inoperable detectors since last STM
  - 45 noisy detectors (30 from pre-launch; 35 at launch) and no inoperable detectors for Terra MODIS
  - 6 noisy detectors (2 from pre-launch; 3 at launch) and 15 inoperable detectors (13 in band 6) for Aqua MODIS
- Spectral (VIS/NIR bands only)
  - Changes in center wavelengths and bandwidths are less than 0.5 and 1.0 nm, respectively, for most spectral bands (only a few exceptions)
- Spatial (all bands)
  - On-orbit band-to-band registrations (BBR) have been stable for both Terra and Aqua MODIS
  - Large BBR offsets in Aqua MODIS between cold FPA and warm FPA band pairs (a known problem since pre-launch)

## Instrument Performance Summary (3)

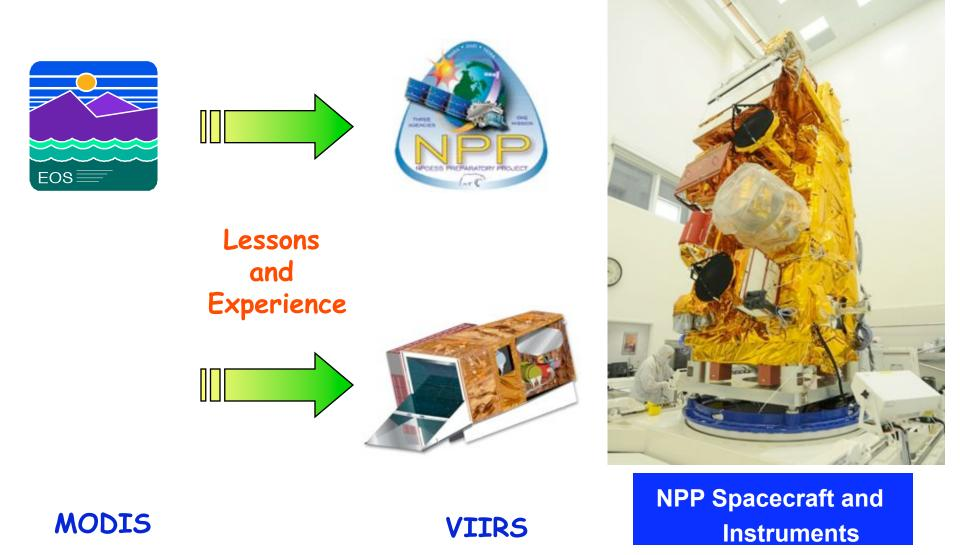
- Excellent geo-location accuracy and stability
  - Terra MODIS RMS (C5): along-track 43m, along-scan 44m
    - C6 expected RMS: along-track 42m, along-scan 42m
  - Aqua MODIS RMS (C5): along-track 47m, along-scan 53m
    - C6 expected RMS: along-track 45m, along-scan 51m
  - Enhanced Terrain Correction (area-based) in C6
  - New DEM and land water mask in C6
- Collection 5 processing status and collection 6 reprocessing plan
  - Provided in the backup slides
- DB of MODIS data products plays an important role
  - Overall 150 stations

# **Challenges and Future Efforts**

- Large changes in VIS spectral band/detector response
  - Mirror side, wavelength, and AOI dependent
  - Changes in sensor response versus scan-angle (RVS) and mirror polarization sensitivity
  - Noticeable impact for bands 8, 9, and 3, and likely other bands, more in Terra MODIS than Aqua MODIS
- Large SD degradation at short wavelengths, especially in Terra MODIS
  - Impact on the quality and accuracy of tracking SD degradation
- Aqua BBR impact on some products derived using bands from both warm and cold FPA (e.g. bands 2 and 7)
- TEB calibration quality over cold targets, mainly in Terra MODIS PV bands
- Calibration consistency between Terra and Aqua MODIS
  - Scene dependent differences (offsets and trends) Improvements made via newly proposed collection 6 LUT Some effects may still exist ...

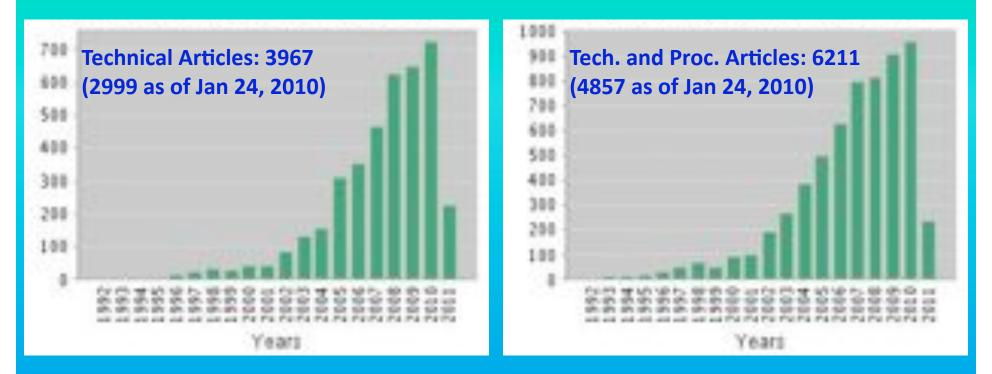
Page 21

# EOS/MODIS to NPP/VIIRS, and beyond



**Page 22** 

### **MODIS** Publication Metrics



#### Average citations: 13-14/per technical article

#### Google Scholar "HITS"

	May 7, 2008	Jan 24, 2010	May 11, 2011
NASA Terra:	19000	27100	34100
NASA Aqua:	8750	11800	16200
NASA MODIS:	14800	19500	30400

### Collection 5 (C5) Processing Status

- Forward processing is typically 1-2 days behind real time
- NRT processing is typically 1.5 hours after observations
- Aqua and Terra deep blue reprocessing (C5.1) completed
- C5.1 Terra Cloud products were reprocessed after a processing flaw was found.
- The C4.1 LST (C4 code with C5 L1 input) is processed for the duration of C5
- C5/5.1 products will be generated through the completion of C6 reprocessing

### Collection 6 (C6) Reprocessing Plan

- C6 L1 and Cloud Mask/Profiles
  - Both PGE01 and PGE03 are ready for C6 reprocessing
  - Testing PGE02 with RSB and TEB Uncertainty updates, new RVS approach
  - Plan to start C6 L1 and Cloud Mask data reprocessing in the summer of 2011 and complete the reprocessing in 3 months.
- C6 Land and Atmospheres reprocessing
  - Atmospheres C6 reprocessing planned at 70x starting early 2012 to be completed by April, 2012.
  - Land C6 reprocessing will proceed at >30x and is expected to start in Summer 2012.
- LP and NSIDC DAACs will ingest land products into their archives at these production rates
- All C5/5.1 atmospheres and L1 products will be archived in LAADS until the next complete reprocessing (C6.x or C7)

#### G. Ye et al.

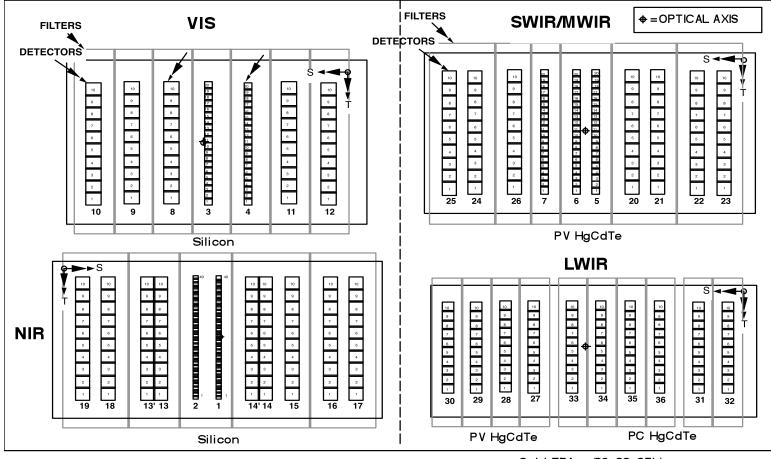
## **MODIS Specifications and Applications**

Primary Use	Band	Bandwidth (nm)	Spectral Radiance <sup>1</sup>	Required SNR	Primary Use	Band	Bandwidth ( <sup>µ</sup> m)	Spectral Radiance <sup>1</sup>	Required NE <sup>∆</sup> T(K)
Land/Cloud/Aerosols Boundaries	1	620 - 670	21.8	128	Surface/Cloud Temperature	20	3.660 - 3.840	0.45 (300K	0.05
	2	841 - 876	24.7	201		21	3.929 - 3.989	2 <b>.</b> 38 (335K	0.2
Land/Cloud/Aerosols Properties	З	459 - 479	35.3	243		22	3.929 - 3.989	0.67 (300K	0.07
	4	545 - 565	29	228		23	4.020 - 4.080	0.79 (300K	0.07
	5	1230 - 1250	5.4	74	Atmospheric Temperature	24	4.433 - 4.498	0.17 (250K	0.25
	6	1628 - 1652	7.3	275		25	4.482 - 4.549	0.59 (275K	0.25
	7	2105 - 2155	1	110	Cirrus Clouds Water Vapor	26	1.360 - 1.390	6	150 (SNR)
Ocean Color/ Phytoplankton/ Biogeochemistry	8	405 - 420	44.9	880		27	6.535 - 6.895	1.16 (24 <b>0</b> K	0.25
	9	438 - 448	41.9	838		28	7.175 - 7.475	2.18 (250K	0.25
	10	483 - 493	32.1	802	Cloud Properties	29	8.400 - 8.700	9.58 (300K	0.05
	11	526 - 536	27.9	754	0 z <b>one</b>	30	9.580 - 9.880	3.69 (250K	0.25
	12	546 - 556	21	750	Surface/Cloud Temperature	31	10.780 - 11.28	<b>09.</b> 55 (300K	0.05
	13	662 - 672	9.5	910		32	11.770 - 12.27	<b>08.</b> 94 (300K	0.05
	14	673 - 683	8.7	1087	Cloud Top Altitude	33	13.185 - 13.48	54.52 (260K	0.25
	15	743 - 753	10.2	586		34	13.485 - 13.78	5 <b>3.</b> 76 (250K	0.25
	16	862 - 877	6.2	516		35	13.785 - 14.08	53.11 (240K	0.25
Atmospheric Water Vapor	17	890 - 920	10	167		36	14.085 - 14.38	52.08 (220K	0.35
	18	931 - 941	3.6	57	<sup>1</sup> Spectral Radiance values are (W/mµm-sr)				
	19	915 - 965	15	250					

– 20 reflective solar bands (RSB: bands 1-19, and 26) from 0.41 -  $2.2\mu m$ 

- 16 thermal emissive bands (TEB: bands 20-25, 27-36) from 3.5 - 14.4 $\mu$ m

#### **MODIS Focal Plane Assemblies (FPA)**

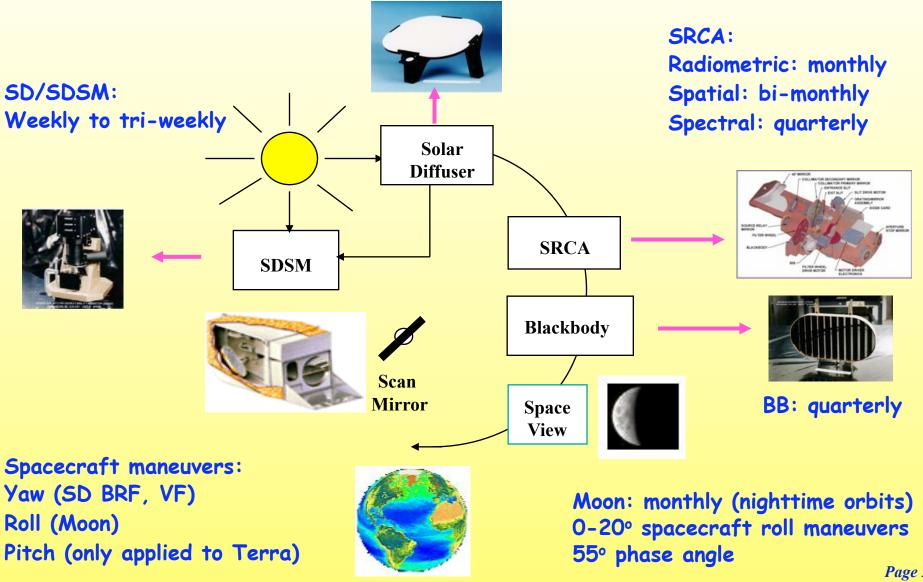




Cold FPAs: (80.83,85k)

#### S: scan direction; T: track direction B13 and B14 have 2 columns of detectors for TDI high and low gain output

# **On-board Calibrator On-orbit Calibration**



**Page 28**